

Old Lake Wilson Road

Project Development and Environment (PD&E) Study

From County Road 532 to Sinclair Road

Osceola County, FL

Financial Project Identification (FPID) Number 448781-1

Efficient Transportation Decision Making (ETDM) No. 14456

Public Hearing – June 13, 2023

THE PRESENTATION WILL BEGIN PROMPTLY AT 6:30 P.M.

Welcome







Old Lake Wilson Road

Project Development and Environment (PD&E) Study

From County Road 532 to Sinclair Road

Osceola County, FL

Financial Project Identification (FPID) Number 448781-1 Efficient Transportation Decision Making (ETDM) No. 14456

The environmental review, consultation, and other actions required by applicable federal environmental laws for this project are being, or have been, carried out by FDOT pursuant to 23, U.S.C. Section 327 and a Memorandum of Understanding dated May 26, 2022, and executed by FHWA and FDOT.

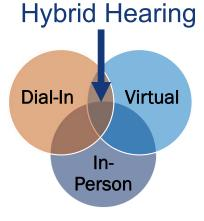
A0

About the Public Hearing



This public hearing is being conducted in a hybrid format:

- In-Person
- Virtual
 H
- Dial-in

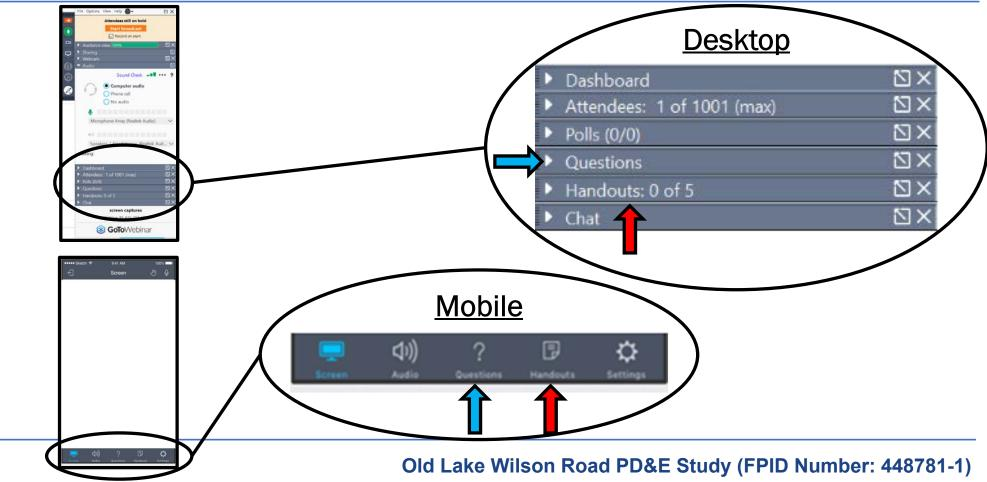


Dial-in attendees are "listen only". A copy of the presentation is available at: www.ImproveOldLakeWilsonRoad.com



GoToWebinar Control Panel







To report a technical issue...









Type a message in the questions box on GoToWebinar control panel Send an email

AAshby@inwoodinc.com

Call 407-494-1009

Title VI Accommodations



Osceola County complies with various non-discrimination laws and regulations, including Title VI of the Civil Rights Act of 1964 and the Americans with Disabilities Act (ADA).

Public participation is solicited without regard to race, color, national origin, age, sex, religion, disability, or family status. Persons wishing to express their concerns relative to compliance with Title VI may do so by contacting:

Brenda Hernandez

Brendai.Hernandez@Osceola.org

407-742-1208

A0

TTY: 711 (Florida Relay System)

"No person shall, on the grounds of race, color, or national origin, be excluded from participation in, be denied the benefits of, or be subjected to discrimination under any program or activity receiving federal assistance."

-Civil Rights Act of 1964

Federal & State Requirements



- Americans with Disabilities Act of 1990 (ADA)
- Title VI of the Civil Rights Act of 1964 and Other Nondiscrimination Laws
- 49 CFR Part 24, Uniform Relocation Assistance and Real Property Acquisition for Federal and Federally-Assisted Programs
- 40 CFR Part 1506, Other Requirements of NEPA

- Section 120.525, F.S. Meetings, hearings, and workshops
- Section 286.011, F.S. Government in the Sunshine Law
- Section 335.199, F.S. Transportation projects modifying access to adjacent property
- Section 339.155, F.S.
 Transportation Planning

Public Notice





Florida Administrative Register





Property owner/tenant letters

Email to project contacts list



Department/project webpage



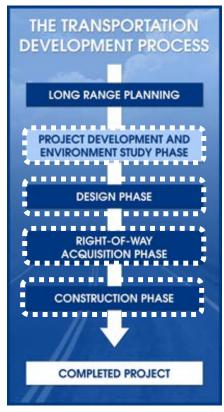
Newspapers

What is a PD&E Study?

A0

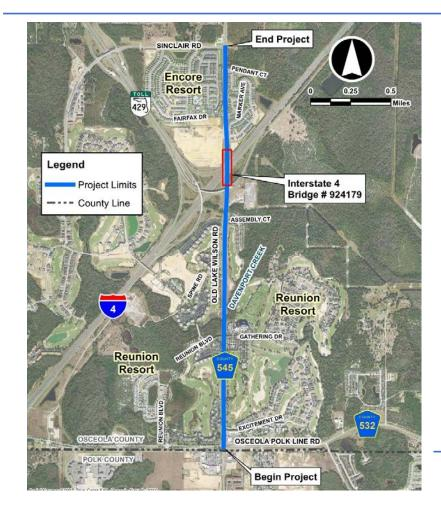
- FDOT's process to adhere to the National Environmental Policy Act of 1969 (NEPA)
- Agencies receiving federal funds must consider a project's impacts on the surrounding environment
- Blending of engineering evaluations, environmental studies, public involvement, and local governments
- This study is focused on capacity and safety improvements and the addition of pedestrian and bicyclist facilities
- A PD&E study is the 2nd step in the transportation development process





Project Information





- Project limits
 - County Road 532 to Sinclair Road
 - Approximately 2-1/2 miles
- Evaluate widening the existing twolane road to a four-lane divided roadway
- Add features for pedestrians and bicyclists





- Existing 2-lane road will become a constraining point between the designed 4-lane widening to the south and the existing 4-lane roadway to the north
- Level of Service "F"
- Average daily traffic volumes exceeding 30,000 vehicles per day by the year 2050
- Gap in bicycle and pedestrian features
- Overall safety improvements including lighting

下方。方

Existing Conditions





- Two-lane undivided rural roadway
- Two 12-foot travel lanes
- Unpaved shoulders
- Signals at CR 532 and Sinclair Road
- Other Intersections
 - Excitement Drive
 - Spine Road
 - Assembly Court
 - Fairfax Drive/Marker Avenue
 - Pendant Court
- Three bridges

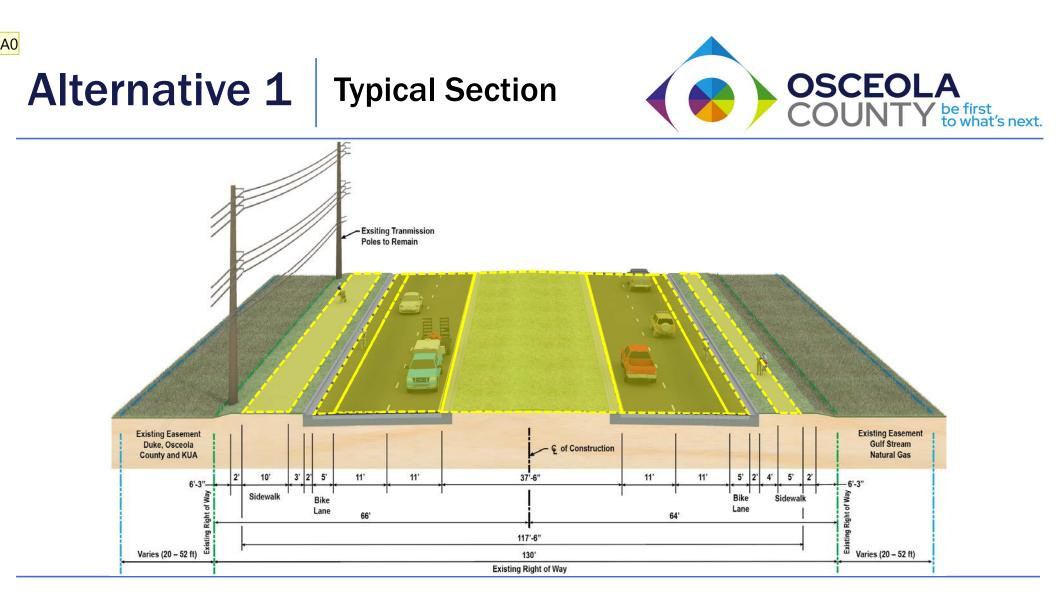
No-Build Alternative

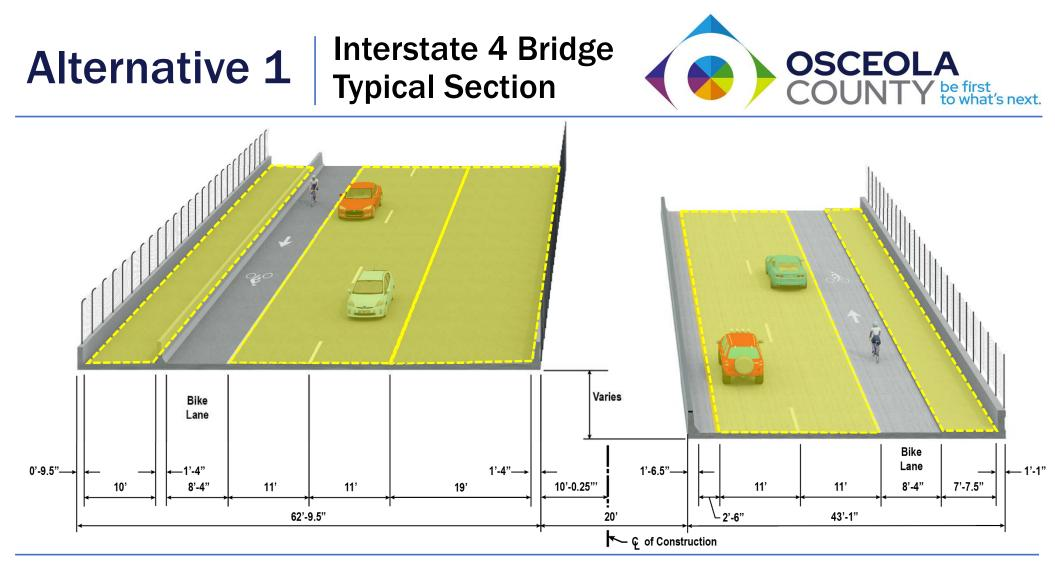
- No improvements would be made
- Only routine maintenance
- Viable option throughout the duration of the study



Old Lake Wilson Road PD&E Study (FPID Number: 448781-1)

OSCEOLA





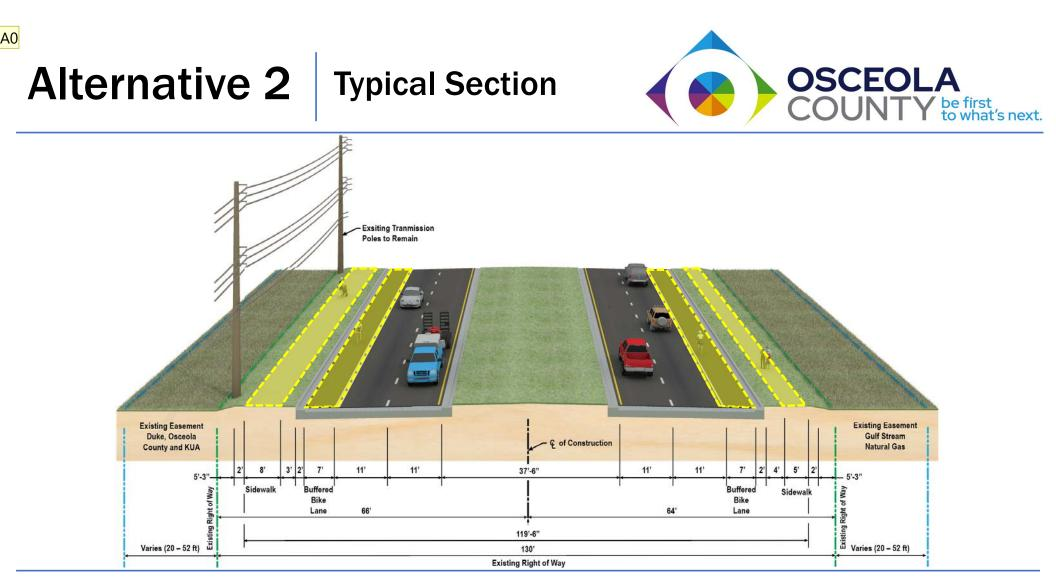
Old Lake Wilson Road PD&E Study (FPID Number: 448781-1)



Alternative 1 Alignment



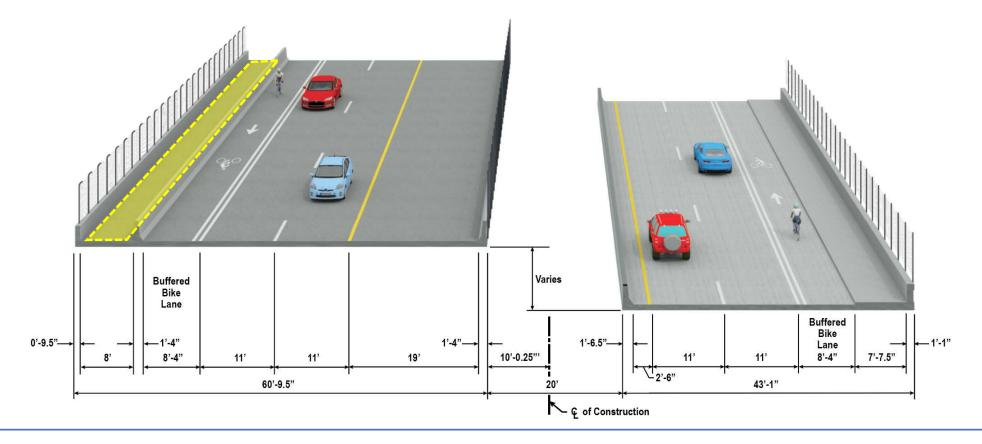




Interstate 4 Bridge Typical Section



Alternative 2



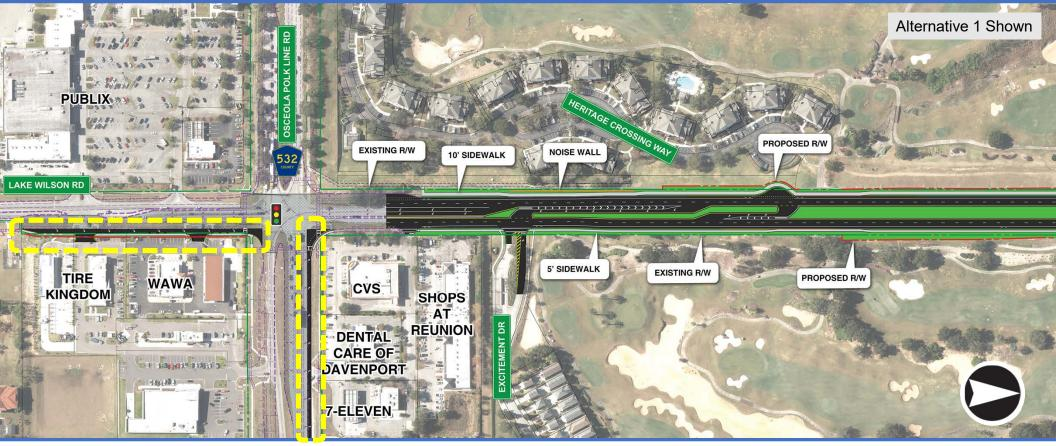
Alternative 2 Alignment







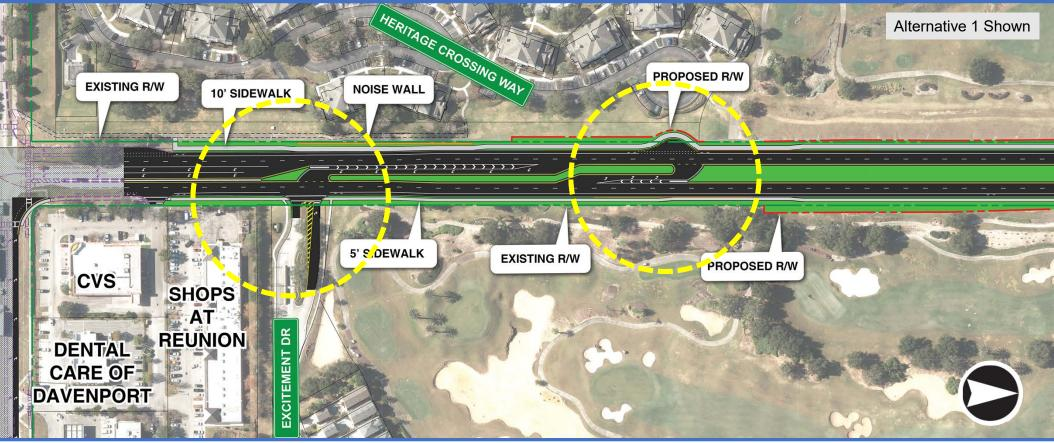




Old Lake Wilson Road PD&E Study (FPID Number: 448781-1)

Intersections Excitement Drive





Old Lake Wilson Road PD&E Study (FPID Number: 448781-1)

Intersections Spine Road



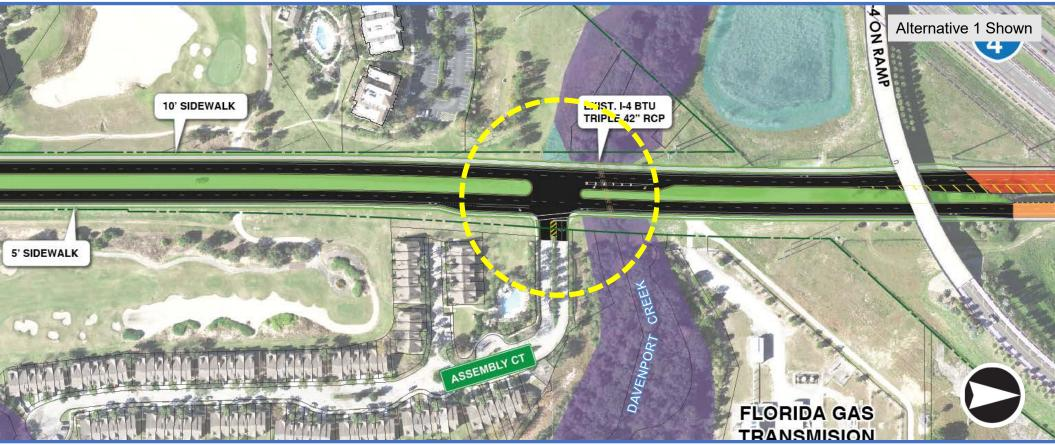


Old Lake Wilson Road PD&E Study (FPID Number: 448781-1)

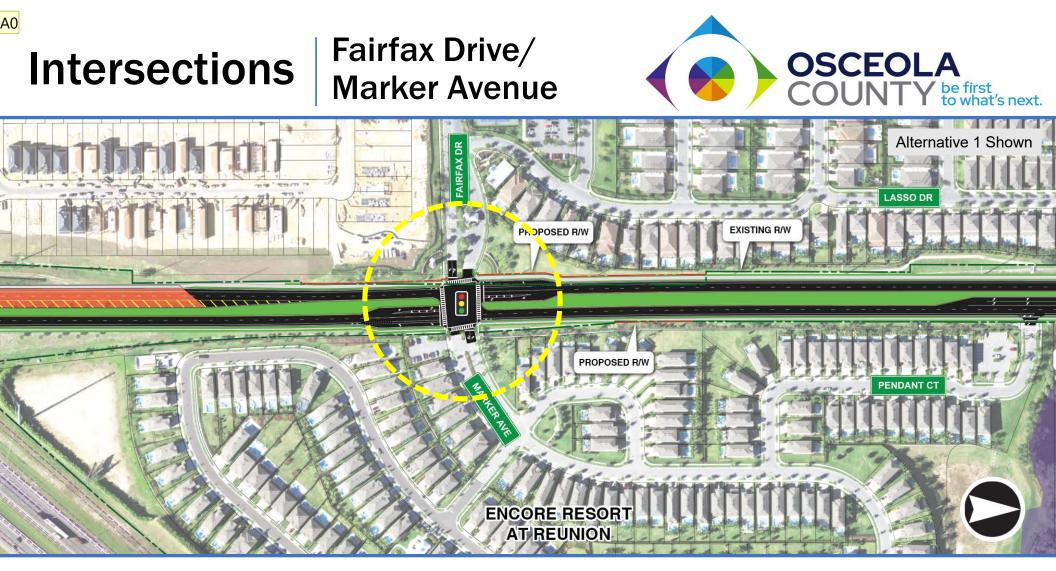
Intersections Assembly Court

A0





Old Lake Wilson Road PD&E Study (FPID Number: 448781-1)



Old Lake Wilson Road PD&E Study (FPID Number: 448781-1)

Intersections Sinclair Road





Old Lake Wilson Road PD&E Study (FPID Number: 448781-1)

Right of Way Acquisition



- Determined during the design phase
- Right of Way phase not currently funded

Osceola County Real Estate Management Director

Paul Satchfield Department of Transportation and Transit Osceola County 1 Courthouse Square, Suite 3100 Kissimmee, FL 34741

Paul.Satchfield@Osceola.org

Alternatives Evaluation



Alternative 1 Segment No Build Alternative 2 (Preferred Alternative) Description **Property Impacts** Parcels Impacted 0 18 18 **Residential Relocations** 0 0 0 0 0 0 **Business Relocations** Pedestrian and Bicycle Features 10 foot sidewalk along west side 8 foot sidewalk along west side 5 foot sidewalk along east side 7 foot on-road bike lanes 5 foot sidewalk along east side Proposed bicycle and pedestrian features No Improvements 5 foot on-road bike lanes *Preferred by the public* Cultural, Natural, & Physical Impacts Potential Species Impacts Low Low None Potential Contamination Sites (Medium/High) 7/0 7/0 None Wetland Impacts (ac) 0.49 0.58 None Floodplain Impacts (ac-ft) 2.01 2.01 None **Potential Impacts to Cultural Resources** Moderate Moderate None Potential Noise Impacts 103 residences / 10 recreational areas 103 residences / 10 recreational areas None **Estimated Costs** Design No Cost \$9,709,000 \$9,623,000 \$7,365,168 **Right of Way** No Cost \$7,349,000 Non-Reimbursable Utility Relocation No Cost \$9,601,000 \$9,601,000 Wetland Mitigation \$74,000 \$88,000 No Cost **Roadway Construction** No Cost \$97.087.000 \$96,226,000 **Construction Engineering & Inspection** No Cost \$9,709,000 \$9,623,000 \$123,928,000 \$122,925,000 **Total Cost** No Cost

Old Lake Wilson Road PD&E Study Evaluation Matrix From County Road 532 to Sinclair Road

Drainage & Pond Sites

- Curb and gutter to collect stormwater runoff and pipes to existing ponds
- Reunion pond sites were designed to account for a four-lane Old Lake Wilson Road
- Drainage agreements mean no new stormwater ponds are needed





Environmental Effects



- Wetlands
- Floodplains
- Protected species
- Water quality
- Contamination sites
- Noise
- Air quality
- Historic structures
- Archaeological sites



Environmental Effects


A0



Feature	Potential Effects of Preferred Alternative
Natural	
Protected Species	3 Federally-Listed Species (eastern indigo snake, wood stork, gopher tortoise) – May Affect, But Not Likely to Adversely Affect (MANLAA)
Wetlands	0.49 acres of wetland impacts
Floodplains	2.01 acre-ft of floodplain impacts. No change to flood risk as a result of these impacts.
Social and Economic	
Economic	Enhanced economic impact by reducing delays and improving mobility
Cultural	
Cultural Resources	No adverse effect to archaeological or historic resources
Physical	
Contamination Sites	Seven sites given a medium potential ranking. Phase II testing will be done during design.
Noise	One noise barrier found feasible and cost reasonable. 14-foot-high wall, 360 feet long at Heritage Crossing on the west side of Old Lake Wilson Road.

Study Schedule





Project Funding

A0



Phase	Fiscal Year
Planning/PD&E	Complete in 2023
Design	Funded in 2023
Right-of-way	Not Funded
Construction	Not Funded

8-10 year process depending on the availability of funding

Project Documents

- West Osceola Branch Library 305 Campus Street Celebration, FL 34747
- Osceola County Administration Building
 1 Courthouse Square
 Kissimmee, FL 34741
- <u>www.ImproveOldLakeWilsonRoad.com</u>







About your Comments and Questions









All comments and questions are part of the **Public Record**.

Please submit your comments and questions by June 27, 2023 A recording of this presentation will be posted following the hearing.

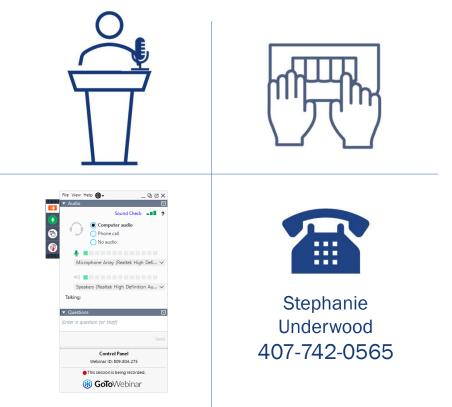
Verbal Comments and Questions



Multiple ways to submit:

A0

- In-person at the microphone
 - Please fill out a **speaker request** card and return to project staff.
- Speak directly to the court reporter
- Enter your comment in the GoTo Webinar Questions box
- By phone, to the Osceola County Project Manager after hearing



Written Comments and Questions



Multiple ways to submit:

- In-person using a comment form
- Online using GoToWebinar
 - Type your comment/question in the Questions box
- Online at the project website
- By email to FDOT Project Manager
- By U.S. mail to Osceola County Project Manager

Project Website

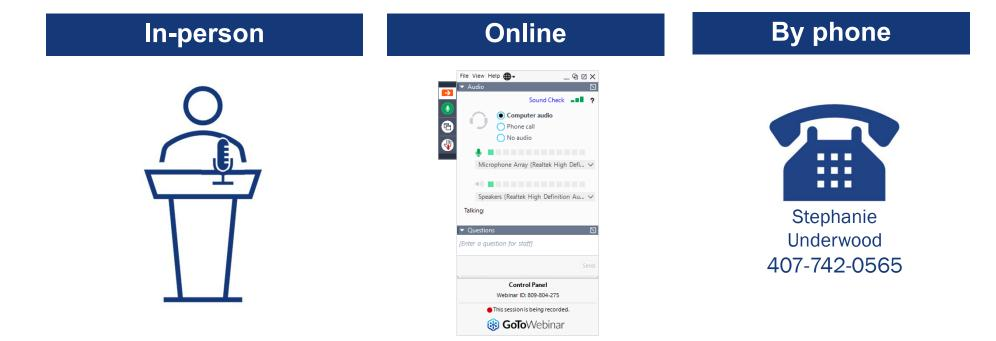
www.ImproveOldLakeWilsonRoad.com

Project Manager Contact Information

Stephanie Underwood, P.E. Department of Transportation and Transit Osceola County 1 Courthouse Square, Suite 3100 Kissimmee, FL 34741

Stephanie.Underwood@Osceola.org





Responses will be provided in writing following the hearing. Please submit your comments or questions by **June 27, 2023**

Online Participants

• Provide your comments/questions in the GoTo Webinar Question Box



In-Person Participants

- Fill out a Speaker Request Card
- Come to the microphone when called upon
- State your name and address
- Provide your comments/questions within the 3- minute time frame.





In-Person Participants

- Fill out a Speaker Request Card
- Come to the microphone when called upon
- State your name and address
- Provide your comments/questions within the 3- minute time frame.





Thank you for Participating



ImproveOldLakeWilsonRoad.com	Please submit comments and questions by June 27, 2023
	Project Manager
	Stephanie Underwood, P.E.
	1 Courthouse Square, Suite 3100
	Kissimmee, Florida 34741
	Stephanie.Underwood@Osceola.org
	407-742-0565